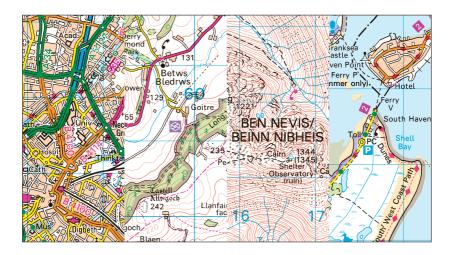


LEGEND

1: 50 000 scale



Customer Information

©Crown copyright 2017. All rights reserved. Version 2017-02

While we have endeavoured to ensure that the information in this product is accurate, we cannot guarantee that it is free from errors and omissions, in particular in relation to information sourced from third parties. Ordnance Survey, OS and OS logos and are registered trade marks of Ordnance Survey Limited, Britain's mapping agency.

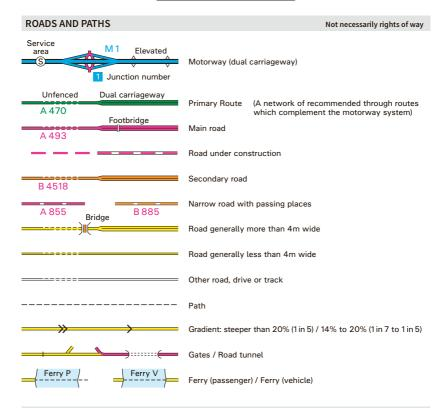
Reproduction in whole or in part by any means is prohibited without the prior written permission of Ordnance Survey Limited.

Additional data sourced from third parties, including public sector information licensed under the Open Government Licence v1.0.

Technical Information

Base map constructed on Transverse Mercator Projection, Airy Ellipsoid, OSGB (1936) datum. Vertical datum mean sea level. The latitude, longitude graticule overlay is on the ETRS89 datum and is compatible with the WGS84 datum used by satellite navigation devices.

Communications



PUBLIC RIGHTS OF WAY

	Footpath
	Bridleway
	Restricted byway (not for use by mechanically propelled vehicles)
-+-+-+-+-+-+-+-	Byway open to all traffic

The representation on this map of any other road, track or path is no evidence of the existence of a right of way.

Danger! Observe warning notices.

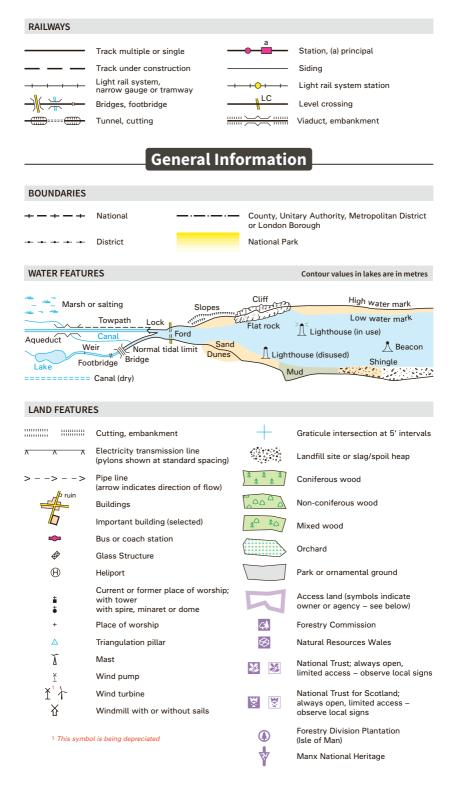
Public rights of way shown on this map have been taken from local authority definitive maps and later amendments.

The symbols show the defined route so far as the scale of mapping will allow.

Rights of way are liable to change and may not be clearly defined on the ground. Please check with the relevant local authority for the latest information. Rights of way are not shown on maps of Scotland.

OTHER PUBLIC ACCESS

• •	National Trail, Scotland's Great Trails, European Long Distance Path and selected Recreational Routes	••••	Other route with public access (not normally shown in urban areas)	
• • •	On-road cycle route		The exact nature of the rights on these routes and the existence of any restrictions may be checked	
0 0 0	O O Traffic-free cycle route		with the local highway authority.	
4 8	Cycle Network number; National / Regional		Alignments are based on the best information available. These routes are not shown on maps of Scotland.	
Danger Area	Firing and Test Ranges in the area.			



ABBREVIATIONS

Br Bridge MS Milestone Mus Museum Cemv Cemeterv Ρ CG Cattle grid Post office PC СН Clubhouse Public convenience (in rural areas) Coll PH Public house College Fm Farm Sta Station Sch School Ho House ΤН Hospl Hospital Town Hall, Guildhall or equivalent University MP Milepost Univ

ARCHAEOLOGICAL AND HISTORICAL INFORMATION

+	Site of antiquity	VILLA	Roman	\sim	Site of battle
\$ m	Visible earthwork	Castle	Non-Roman		(with date)

Information sourced from Historic England, Historic Environment Scotland and the Royal Commission on the Ancient and Historical Monuments of Wales.



See our website for full list

Where two heights are shown, the first is the height of the natural ground in the location of the triangulation pillar, and the second (in brackets) to a separate point which is the natural summit.

Tourist Information

×	Viewpoint 180° 👗 💭	Camp site / Caravan site
*	Viewpoint 360°	Camping and caravan site
V	Visitor centre	Selected places of tourist interest
•	Walks / trails	Information centre, all year / seasonal
1	Nature reserve	Parking
X	Picnic site	Park & Ride, all year / seasonal
	Youth hostel	Phone, public / emergency / roadside assistance
	Golf course or links	Recreation / leisure / sports centre
:::	Garden / arboretum	World Heritage site or area
	2	The roadside assistance symbol is being depreciated and

² The roadside assistance symbol is being depreciated and will not appear on maps revised after February 2016.

1

Scree

CONVERSION

METRES - FEET

1 metre = 3.2808 feet 1000 -- 3000 900 -11111111 800 2500 700 2000 600 -500 -Ξ 1500 400 -Metres 0 🗏 0 Feet

15.24 metres = 50 feet